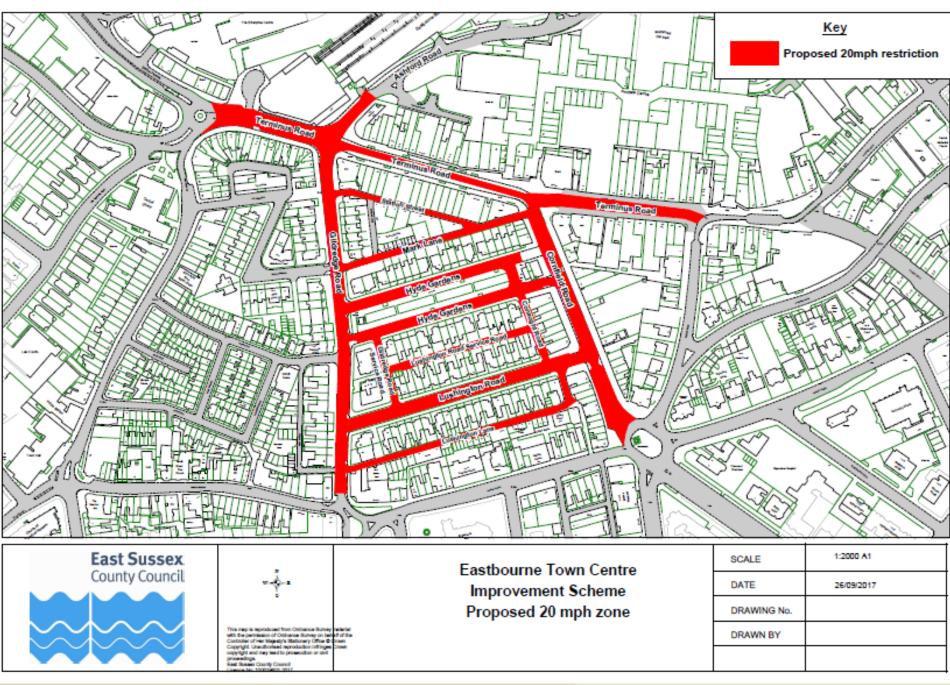
# Traffic Regulation Order: Eastbourne Town Centre Improvement Scheme (ETCIS)

Proposed 20 MPH zone, bus lanes, parking and prescribed routes to facilitate the implementation of the ETCIS

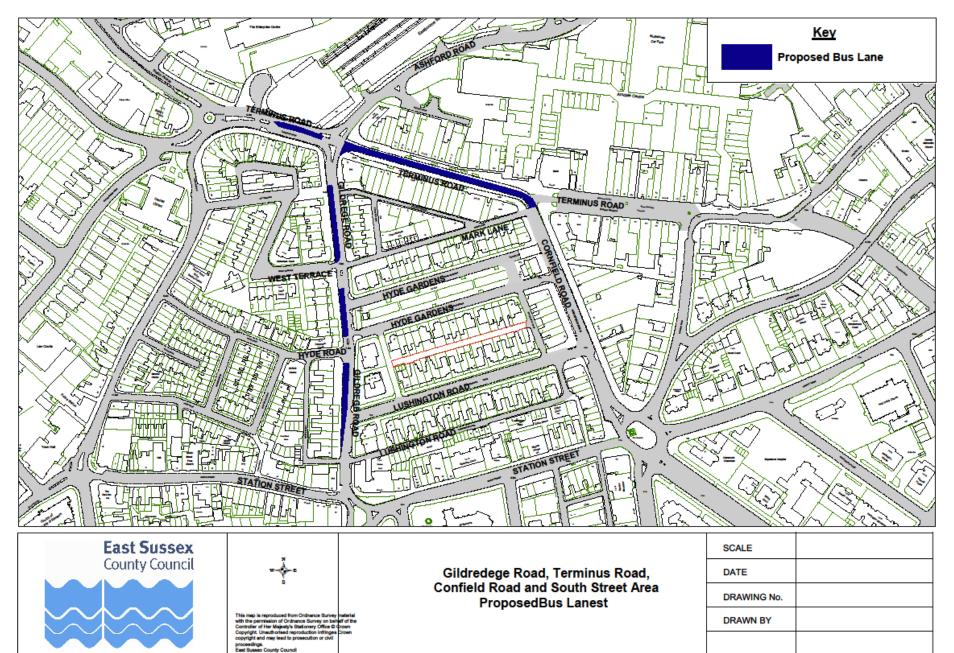


## Proposed 20 MPH Zone



46

#### **Proposed Bus Lanes**



47














50

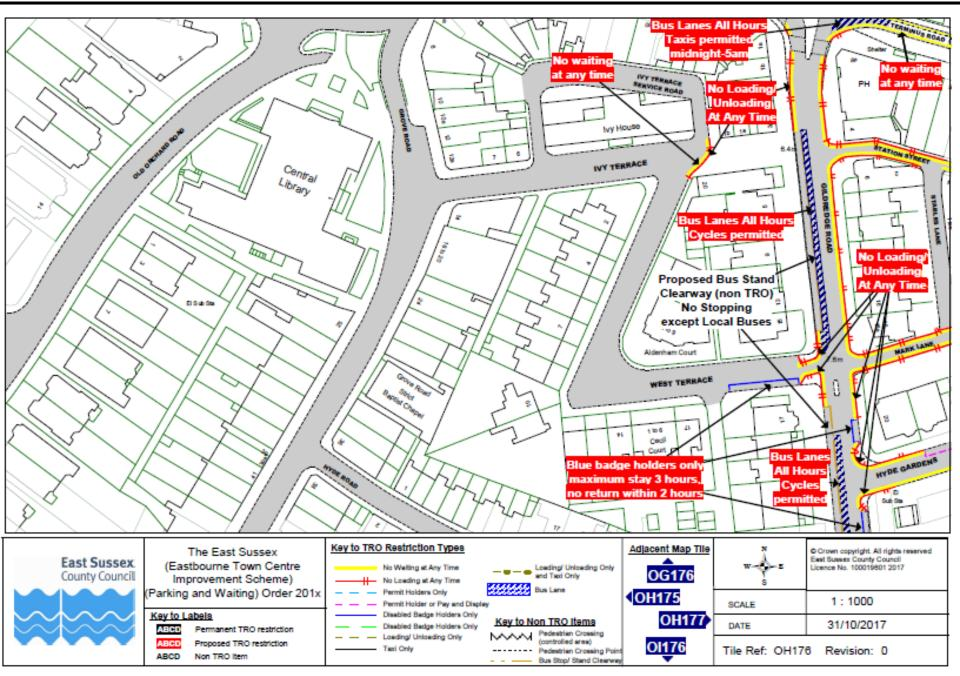




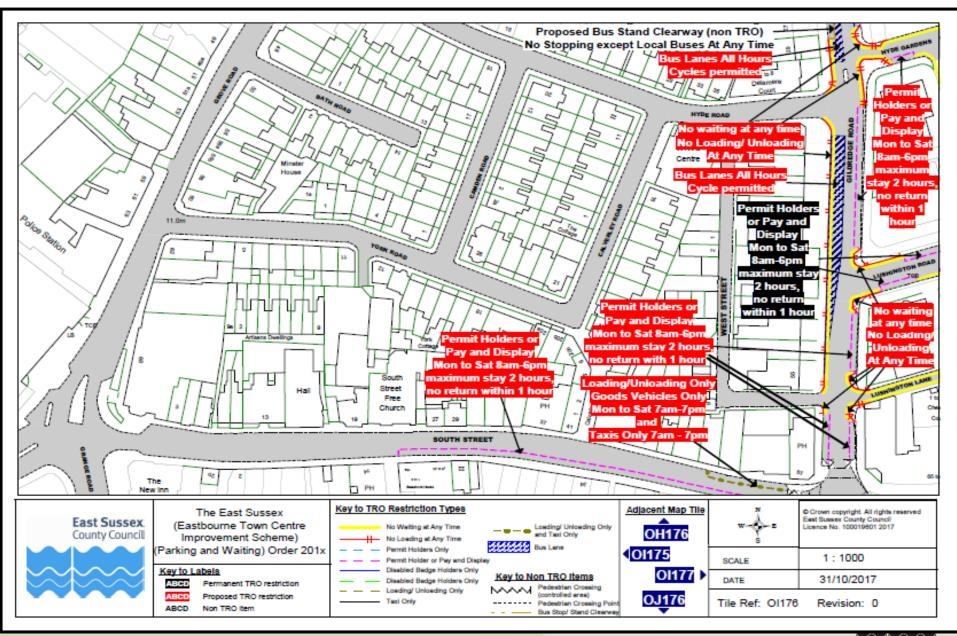




### Parking & Waiting Restrictions- Gildredge Road (north)

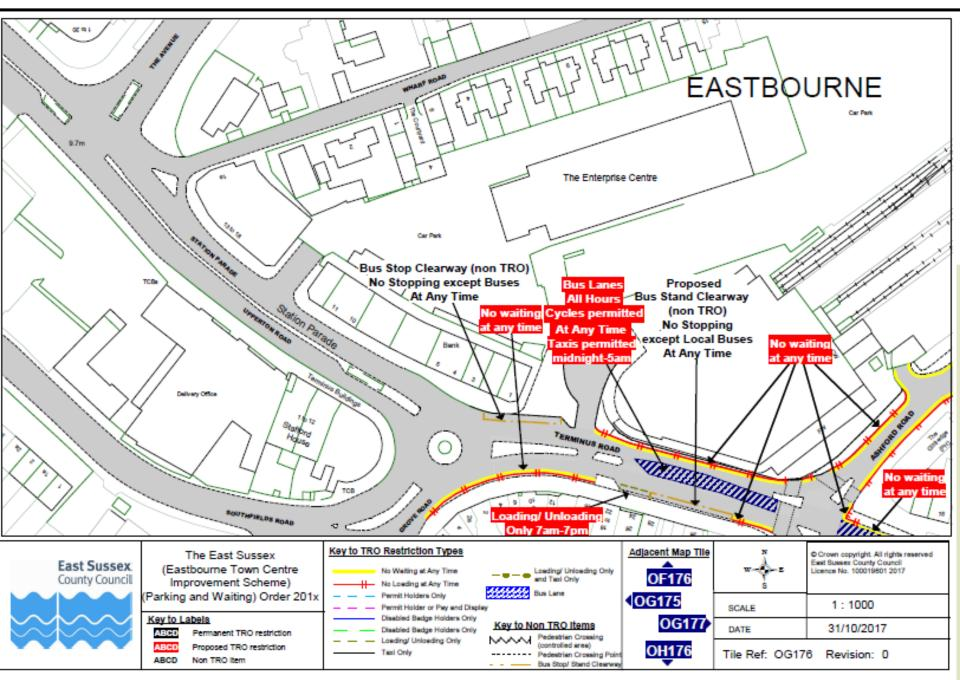


### Parking & Waiting Restrictions- Gildredge Road (south)

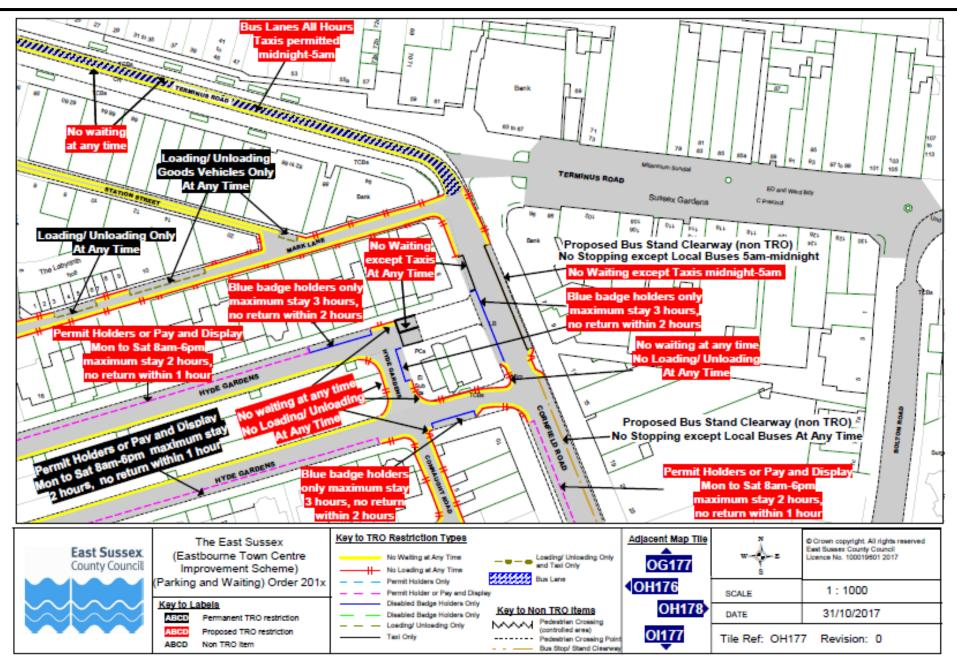




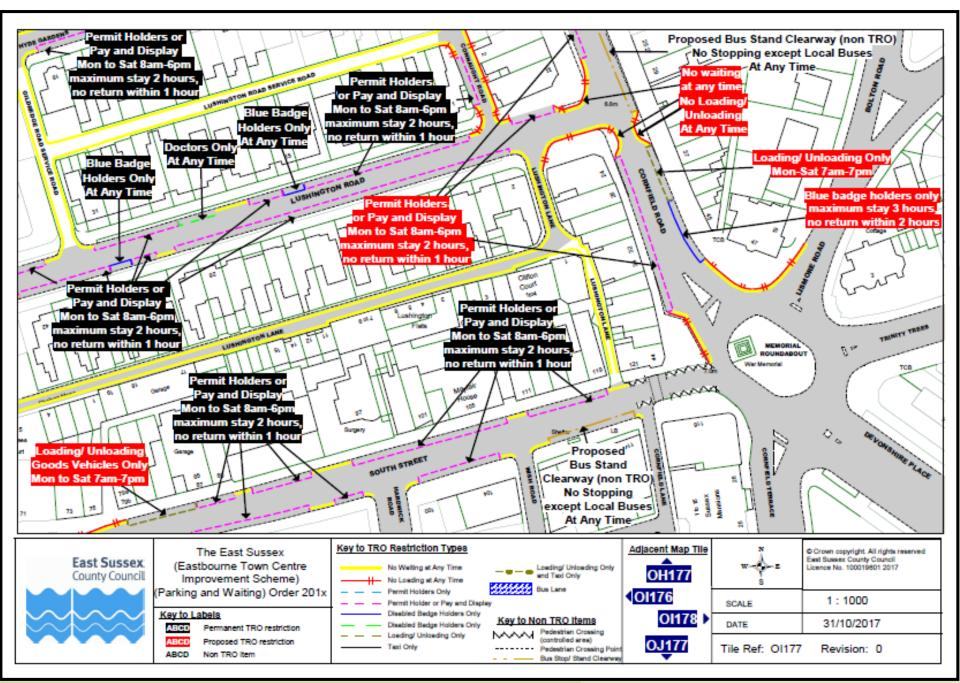
#### Parking & Waiting Restrictions- Terminus Road



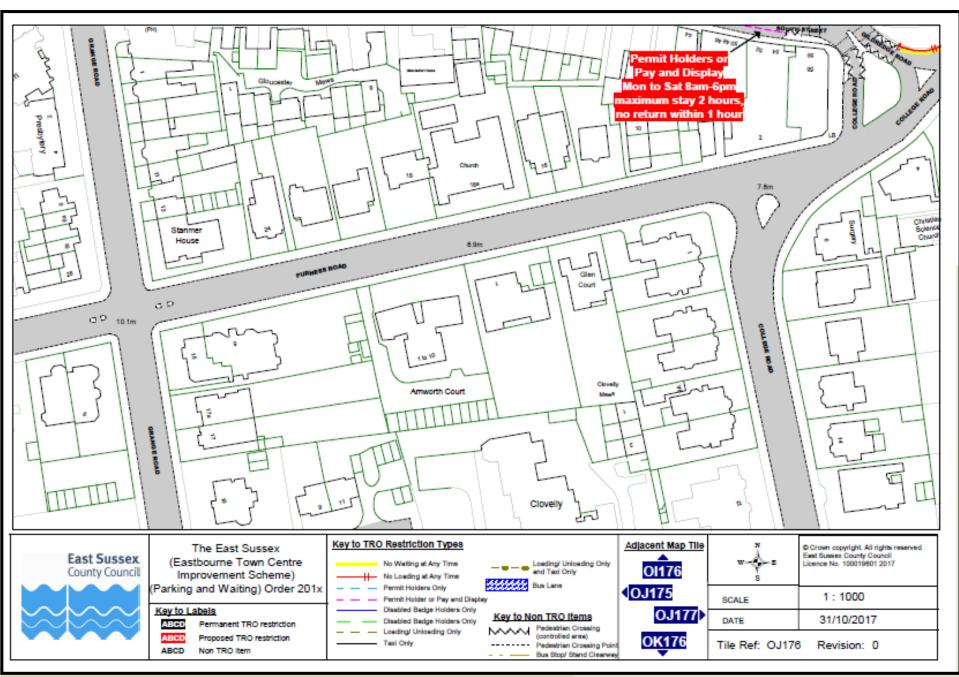
## Parking & Waiting Restrictions- Cornfield Road (north)



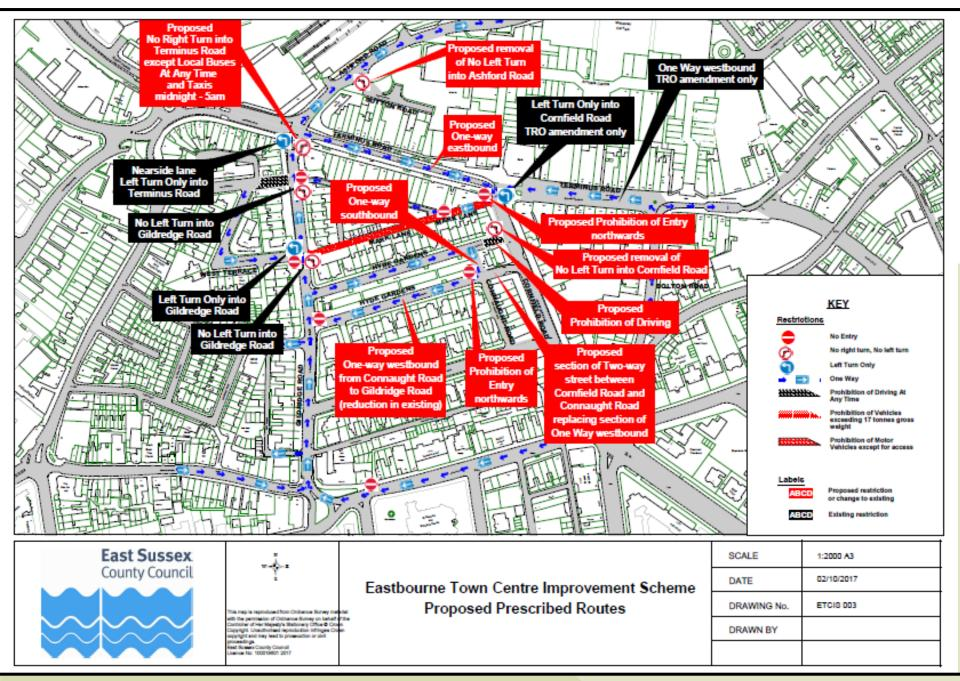
## Parking & Waiting Restrictions- Cornfield Road (south)



### Parking & Waiting Restrictions- South Street (west)



## **Proposed Prescribed Routes**



# Traffic Regulation Order: Eastbourne Town Centre Improvement Scheme (ETCIS)

Proposed 20 MPH zone, bus lanes, parking and prescribed routes to facilitate the implementation of the ETCIS

